

Water Management





The Water Resource

Water use is increasing worldwide in light of population growth, economic development and changing consumption patterns.

The current collection and distribution model is severely challenged by climate change, which generates highly variable situations including periods of heavy rainfall and periods of drought. Companies in the sector must therefore organise themselves and change their management model to cope with the varying demands.

Investments in Italy

Several initiatives have been launched across Italy to promote processes to restore the efficiency of water distribution networks as part of the Integrated Water Service.

These initiatives are now supported by **national funding lines** that take up the guidelines, regulations and directives of the European Community.

The National Recovery and Resilience Plan (NRRP) addresses interventions and projects that can be funded by the European Community for the entire water life cycle, including Water Losses (M2C4 Inv. 4.2).

Challenges

- Constant dialogue with network remote control systems.
- Effective supervision of the operation of the network and water network systems.
- Accurate analysis of parameters acquired in real time.
- Continuous comparison with historical data in databases.
- Ability to intervene remotely on a priority basis, activating field teams for the necessary operational and maintenance interventions.
- Ability to guarantee timely interventions, ensuring continuity of service to citizens.

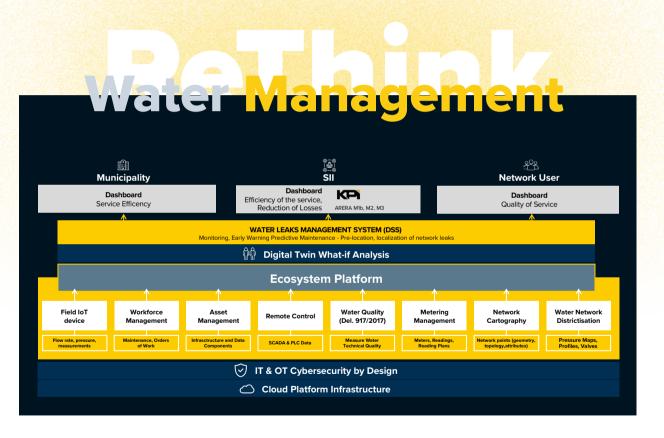


Our Approach

Engineering has developed a specific Composable Platform to support the management of utilities infrastructures impacted by the NRRP investment lines in the **Water**, **Power & Gas**, **Heating**, and **Waste** market areas. Based on the needs of the main stakeholders of the reference ecosystem, it is a horizontal technological platform that integrates Engineering's platforms & solutions with other market solutions, thanks to the construction of a network of partnerships that guarantee the best skills in terms of both business processes and technologies.

What is it?

To support the challenges of Integrated Water Service Authorities in the coming years, we have developed our **Water Management Solution (WMS)**, a Composable Platform that adopts an end-to-end approach applied to business processes and operational activities designed to **manage and reduce water losses**.





Survey of water networks

Acquisition and digitisation of information on a GIS platform, supporting hydraulic engineering experts in the management of their activities (knowledge of assets, survey, use of computerisation devices in the field) and in the quality of the data acquired (hydraulic congruence, documents associated with individual points in the network).

Hydraulic modelling of networks

"Real Time" sharing of data on field instruments and desktops, with the possibility for operators to carry out preliminary analyses of the data surveyed, topographical surveys, optimisation of any recycling survey, georeferencing of measurements taken for greater precision, processing and calibration of hydraulic models, management of hydraulic analysis (schematisation of element calculations, characterisation and allocation of water demand, simulations to be carried out). It also supports the management of short-term monitoring campaigns aimed at acquiring pressure and flow rate data at significant points in the network, optimal estimation of pipe roughness, hourly consumption coefficients of utilities and water loss coefficients of network nodes.

Districtisation of networks and loss control

- Optimisation of water activities, enhancement of districts, generation of pressure and leakage maps according to the modelling carried out, definition of the criticality map to be addressed with pressure regulation, data transmission from the field.
- Data acquisition from utilities (periodic, scheduled), mode of exchange with management systems.
- Identification and assessment of water losses, planning of activities, investment management (support for the design of new networks and/or their upgrading).

Pre-localisation of network losses

- Leakage research using simulation tools based on Al and sensor data already in use, calibration of water loss coefficients differentiated by zone, design of step tests to be carried out at night time on the network, identification of sub-areas or sectors where the lost flow rate is greater, refinement of prelocalisation using noise-logger.
- Analysis of information from asset management for the evaluation of the infrastructure (pipe age,

What Does it Do?

breakage history, material composition, list of ordinary and extraordinary maintenance operations, etc.) in correlation with data from other data sources (e.g. satellite radar images).

Localisation of losses

Accurate localisation of leaks by correlating the data obtained from the simulation with those received from the solution's sensors, with identification of the point(s) of leakage using tools and equipment useful for finding leaks, parameter verification methods, spatial navigation (planned route), address search sent by DSS.

Identification of replacement activities/rehabilitation of network sections

- Field verification of pre-located areas with indication of leaks found, evaluation of network monitoring parameters through data integration from all applications involved with respect to expected axes of observation, decision support based on geospatial analysis, network analysis, data mining, machine learning, Al; definition of axes of observation of phenomena related to water leaks.
- Ability to aggregate data from heterogeneous

- sources, with structured and unstructured data, ability to build new value from integrated data for homogeneous axes of observation (quality, efficiency, effectiveness).
- Ability to measure NRRP objectives through ARERA KPIs, added value offered on data aggregation from heterogeneous sources, many years of experience in the observation of water phenomena, technological skills to qualify the axes of predictive analysis and decision making thanks to the join on water business processes.

Decision support

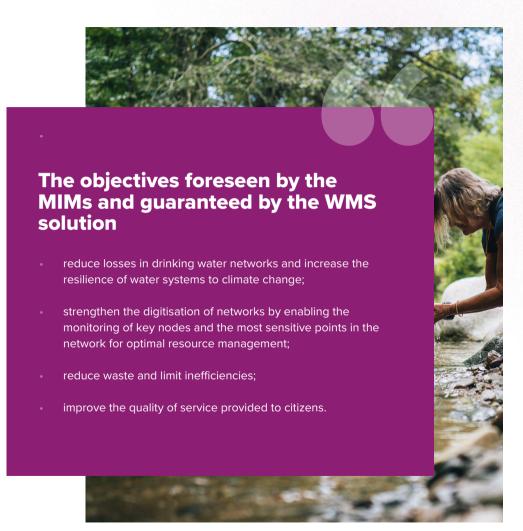
Thanks to a data driven approach in near real time mode, information acquired in real time to assess and manage critical issues in the day to day (abnormal flow rates, impromptu leaks) is managed through:

- Management of an Early Warning System to support interventions that are necessary to the timely resolution of incidents.
- Creation of observation axes of phenomena based on axis and time variables (past, present, future):
 - Effectiveness: leakage reduction vs. target objectives, water demand allocation (including what-if analysis scenarios), water balance

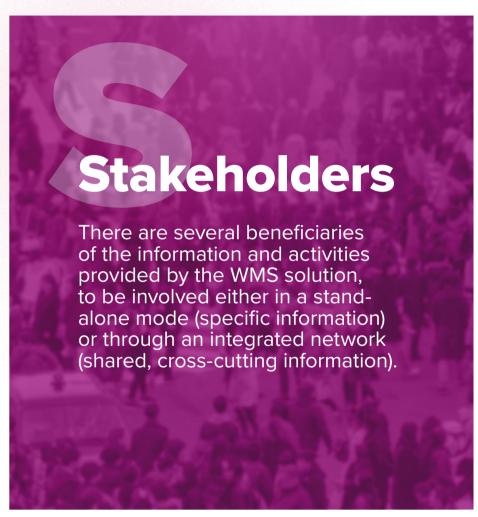
- calculation, quantity of flow recovered M1, Asset monitoring.
- Efficiency: ageing indicators, ordinary and extraordinary interventions, peak management, consumption optimisation, district optimisation.
- Quality: restoration time, breakage rate, reduction of extraordinary interventions.
- Management and alerting of **teams in the field**, with the possibility of defining on-the-field training paths to optimise ordinary/extraordinary maintenance interventions.
- **Planning management**, with long-term analysis of the progressive deterioration of the network, thanks to statistical information (critical network points, types of problematic devices, etc.).
- Ability to measure NRP objectives through ARERA
 KPIs as required by the MIMs.

What value for Stakeholders?

- Efficient and sustainable management of water: effective control and management of activities guarantees a better quality of service for the final user (proactive and preventative management), while continuing to raise awareness of more careful management of the resource.
- Improvement of operational effectiveness: the proposed project approach
 favours the industrialisation of operational processes, nurturing skills management
 centred on digital innovation.
- Development of an informed knowledge of one's own water assets: the quality
 of the information collected, the integration and constitution of useful "new data"
 to improve awareness of the infrastructure, enabling prudent investments over
 time.
- Improvement of public-private relations: Ithe evolutions proposed by system
 integrators will be part of a shared frame of reference, enabling an effective
 enhancement of the relationship and collaboration between the parties, promoting
 a continuous improvement approach.







Users

Guarantee responses in terms of overall service quality, with support for the valorisation of the water asset, partly also through specific campaigns.

School

For environmental sustainability issues, with environmental awareness to be raised.

Municipalities & Local Communities

Enhancing the territorial connection through objectives and results achieved and improved over time.

Trade associations

Interact with trade associations to improve the Water Service Divide.

Institutions

Entities with control functions must have an informed approach on the evolutions initiated through the investments assigned.

Media

Structured actions to raise awareness and education on the importance of water, enabling information campaigns on the correct use and of the water resource.

Why choose us?

- End-to-end coverage of all operational processes required for water loss management.
- Process-driven approach in the analysis and implementation of the project solution, through the definition
 of an operational WBS (Work Breakdown Structure) consistent with the objectives and requirements of the
 Ministry of Sustainable Infrastructures (MIMs).
- Safeguarding investments made over time on existing applications with a "best fit" technological approach
 for new elements.
- **Enhancement of the existing application stack**, with integrations on systems external to the water loss project proposal (Accounting, HR, etc.).
- **Expertise on water processes**, also considering the availability of business solutions applicable to the project (Remote Control, Water Quality, Metering Data Management).
- **"Data-driven" orientation** with the ability to generate new value through the integration of data from heterogeneous sources and relating to the water network of the Managing Authority.
- Management of the overall governance of the skills required to manage the project in a comprehensive manner (partnership ecosystem).









- www.eng.it
- in Engineering Ingegneria Informatica Spa
- @LifeAtEngineering
- **X** @EngineeringSpa

